


SITE APPRAISAL PHOTOGRAPH A



SITE APPRAISAL PHOTOGRAPH B



SITE APPRAISAL PHOTOGRAPH C



DATE TAKEN: MARCH 2016

RECOMMENDED VIEWING DISTANCE: 20CM @A1

SITE APPRAISAL PHOTOGRAPHS: A - C

LAND AT TEVERSHAM ROAD, FULBOURN


Hedgerow along railway embankment



SITE APPRAISAL PHOTOGRAPH D



SITE APPRAISAL PHOTOGRAPH E



SITE APPRAISAL PHOTOGRAPH F



FULBOURN

RECOMMENDED VIEWING DISTANCE: 20CM @A1

DATE TAKEN: MARCH 2016

LAND AT TEVERSHAM ROAD,

PHOTOGRAPHS: D - F


SITE APPRAISAL

Hedgerow between Field F1 and F2





SITE APPRAISAL PHOTOGRAPH G



SITE APPRAISAL PHOTOGRAPH H




DATE TAKEN: MARCH 2016


RECOMMENDED VIEWING DISTANCE: 20CM @A1

SITE APPRAISAL PHOTOGRAPHS: G - H

LAND AT TEVERSHAM ROAD, FULBOURN



SITE APPRAISAL PHOTOGRAPH I



SITE APPRAISAL PHOTOGRAPH J



SITE APPRAISAL PHOTOGRAPH K



DATE TAKEN: MARCH 2016

RECOMMENDED VIEWING DISTANCE: 20CM @A1

SITE APPRAISAL PHOTOGRAPHS: J - K

LAND AT TEVERSHAM ROAD, FULBOURN