
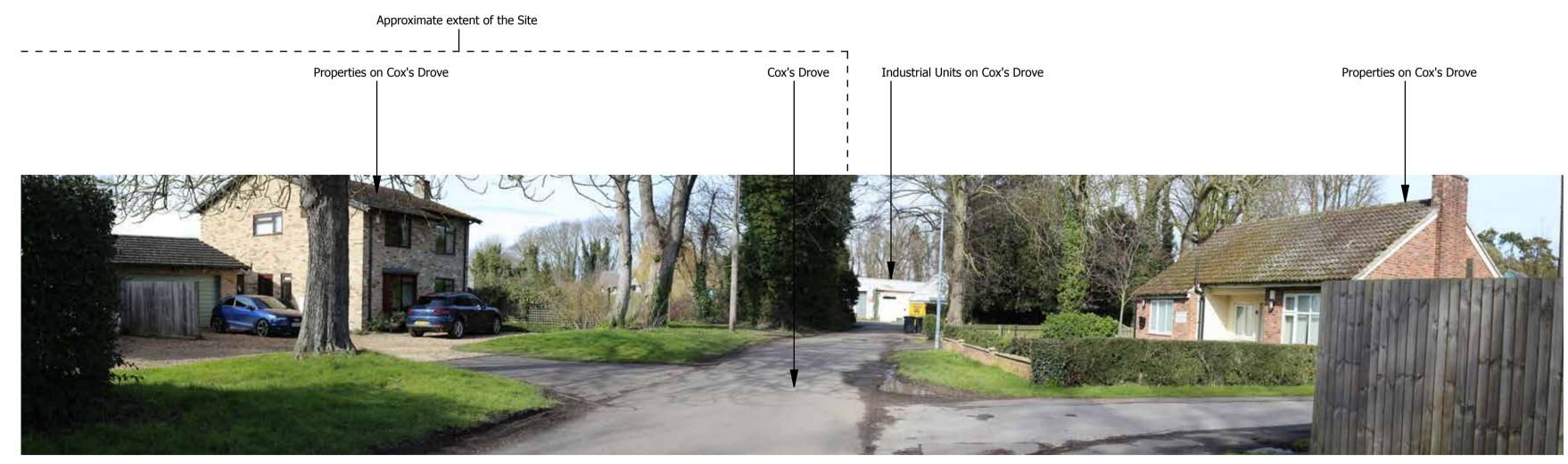
## Approximate extent of the Site



SITE CONTEXT PHOTOGRAPH 1: VIEW FROM COX'S DROVE, LOOKING WEST



SITE CONTEXT PHOTOGRAPH 2: VIEW FROM COX'S DROVE, LOOKING WEST



SITE CONTEXT PHOTOGRAPH 3: VIEW FROM COX'S DROVE, LOOKING NORTH

LAND AT TERVERSHAM ROAD, FULBOURN

SITE CONTEXT PHOTOGRAPHS: 1 - 3

RECOMMENDED VIEWING DISTANCE: 20CM @A1

**DATE TAKEN: MARCH 2016** 

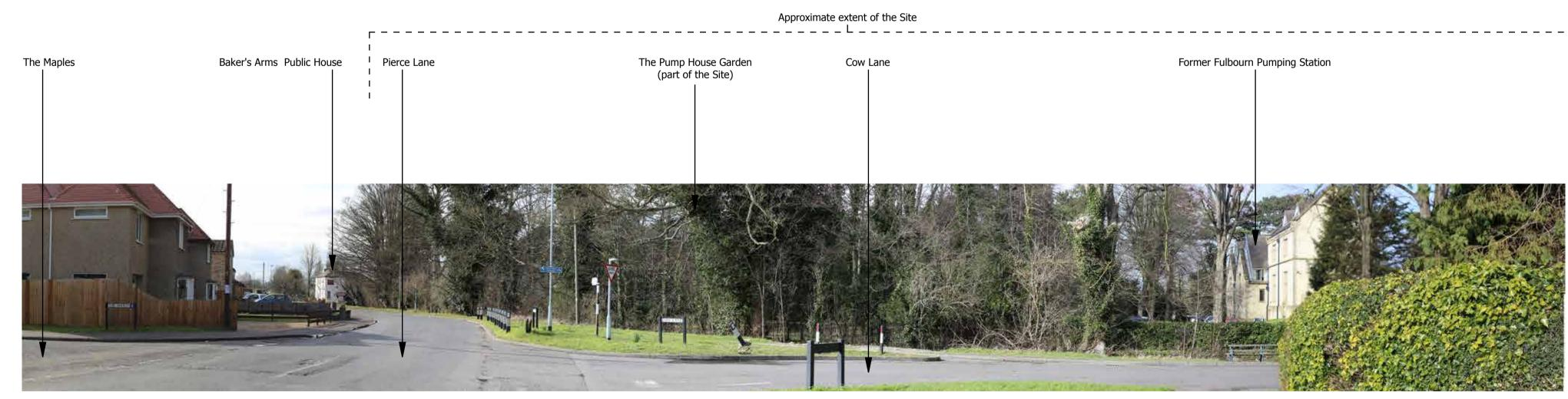




SITE CONTEXT PHOTOGRAPH 4: VIEW FROM COW LANE, LOOKING NORTH



SITE CONTEXT PHOTOGRAPH 5: VIEW FROM COW LANE, LOOKING NORTH



SITE CONTEXT PHOTOGRAPH 6: VIEW FROM INTERSECTION BETWEEN PIERCE LANE AND COW LANE, LOOKING NORTH


LAND AT TERVERSHAM ROAD, FULBOURN

SITE CONTEXT PHOTOGRAPHS: 4 - 6


RECOMMENDED VIEWING DISTANCE: 20CM @A1

DATE TAKEN: MARCH 2016





SITE CONTEXT PHOTOGRAPH 7: VIEW FROM PIERCE LANE, LOOKING NORTH



SITE CONTEXT PHOTOGRAPH 8: VIEW FROM INTERSECTION BETWEEN PIERCE LANE AND TEVERSHAM ROAD, LOOKING NORTH-EAST



SITE CONTEXT PHOTOGRAPH 9: VIEW FROM TEVERSHAM ROAD, LOOKING EAST


LAND AT TERVERSHAM ROAD, FULBOURN

SITE CONTEXT PHOTOGRAPHS: 7 - 9

RECOMMENDED VIEWING DISTANCE: 20CM @A1

DATE TAKEN: MARCH 2016





SITE CONTEXT PHOTOGRAPH 10: VIEW FROM CAMBRIDGE ROAD, LOOKING NORTH



SITE CONTEXT PHOTOGRAPH 11: VIEW FROM PUBLIC RIGHT OF WAY 95/15, LOOKING SOUTH



SITE CONTEXT PHOTOGRAPH 12: VIEW FROM PUBLIC RIGHT OF WAY 95/15, LOOKING SOUTH

LAND AT TERVERSHAM ROAD, FULBOURN


SITE CONTEXT PHOTOGRAPHS: 10 - 12

PROW 95/15

RECOMMENDED VIEWING DISTANCE: 20CM @A1

**DATE TAKEN: MARCH 2016** 





**Golf Course** 

SITE CONTEXT PHOTOGRAPH 13: VIEW FROM PUBLIC RIGHT OF WAY 95/15, LOOKING SOUTH



SITE CONTEXT PHOTOGRAPH 14: VIEW FROM WANDLEBURY COUNTRY PARK, LOOKING NORTH

LAND AT TERVERSHAM ROAD, FULBOURN

SITE CONTEXT PHOTOGRAPHS: 13 - 14

RECOMMENDED VIEWING DISTANCE: 20CM @A1

**DATE TAKEN: MARCH 2016** 

