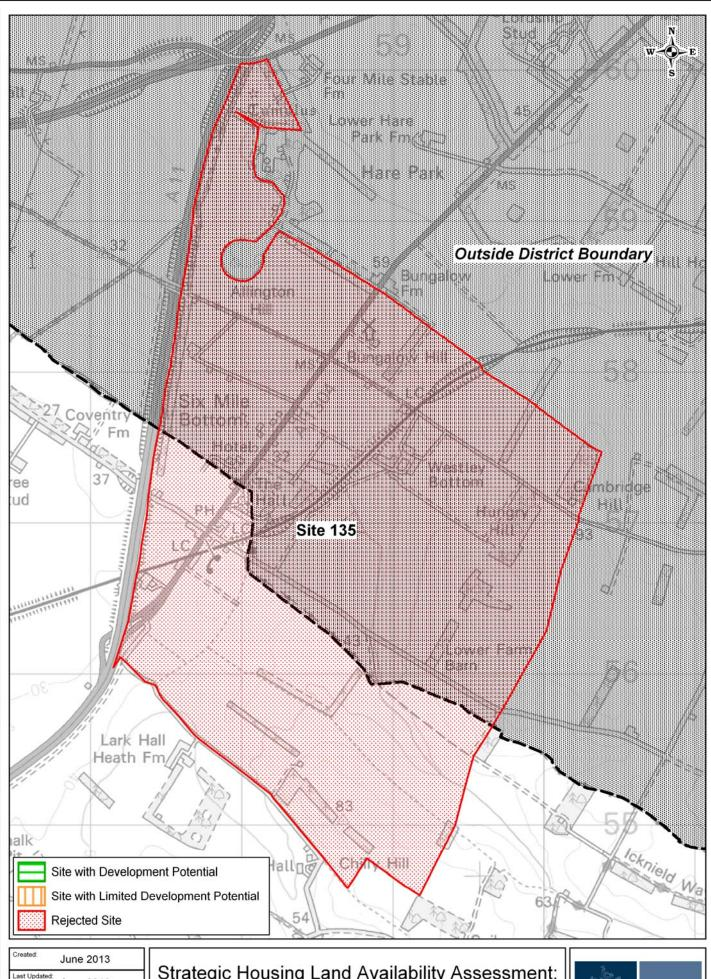


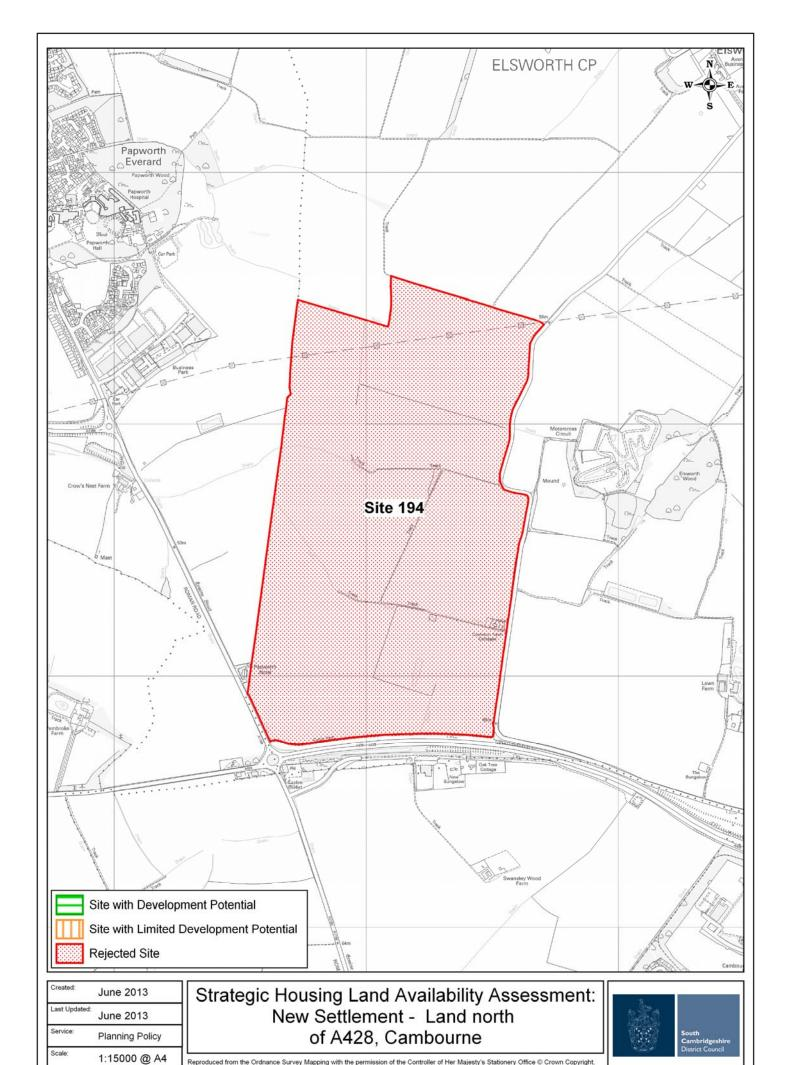
Reproduced from the Ordnance Survey Mapping with the permission of the Controller of Her Majesty's Stationery Office © Crown Copyright. Unauthorised reproduction infringes Crown Copyright and may lead to prosecution or civil proceedings.

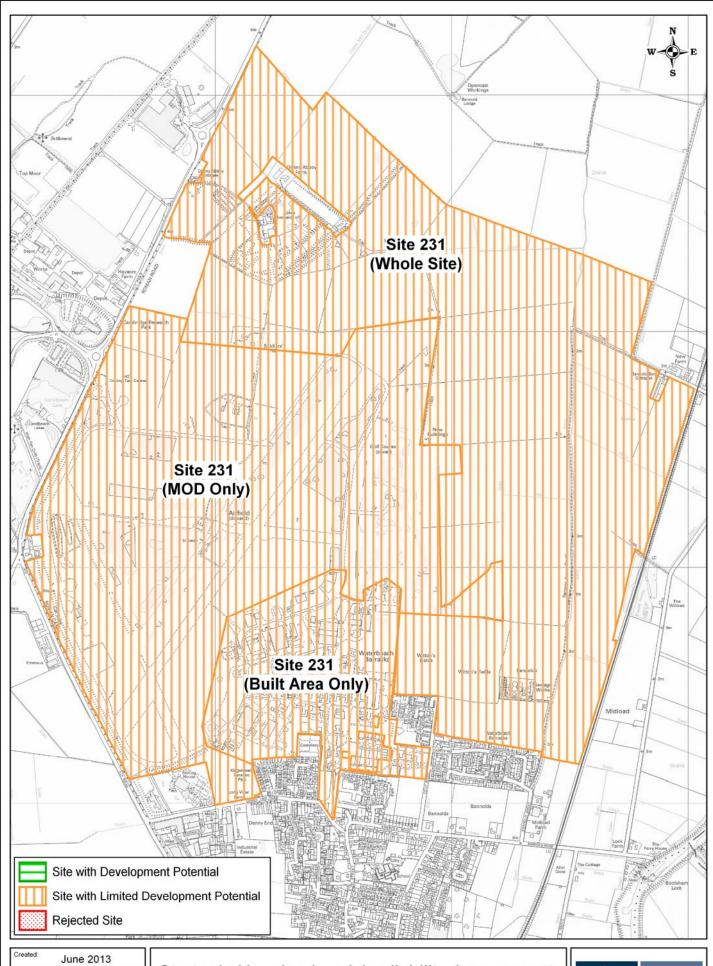
SCDC Licence 100022500 (2013)



Strategic Housing Land Availability Assessment: New Settlement - Land at Six Mile Bottom







 Created:
 June 2013

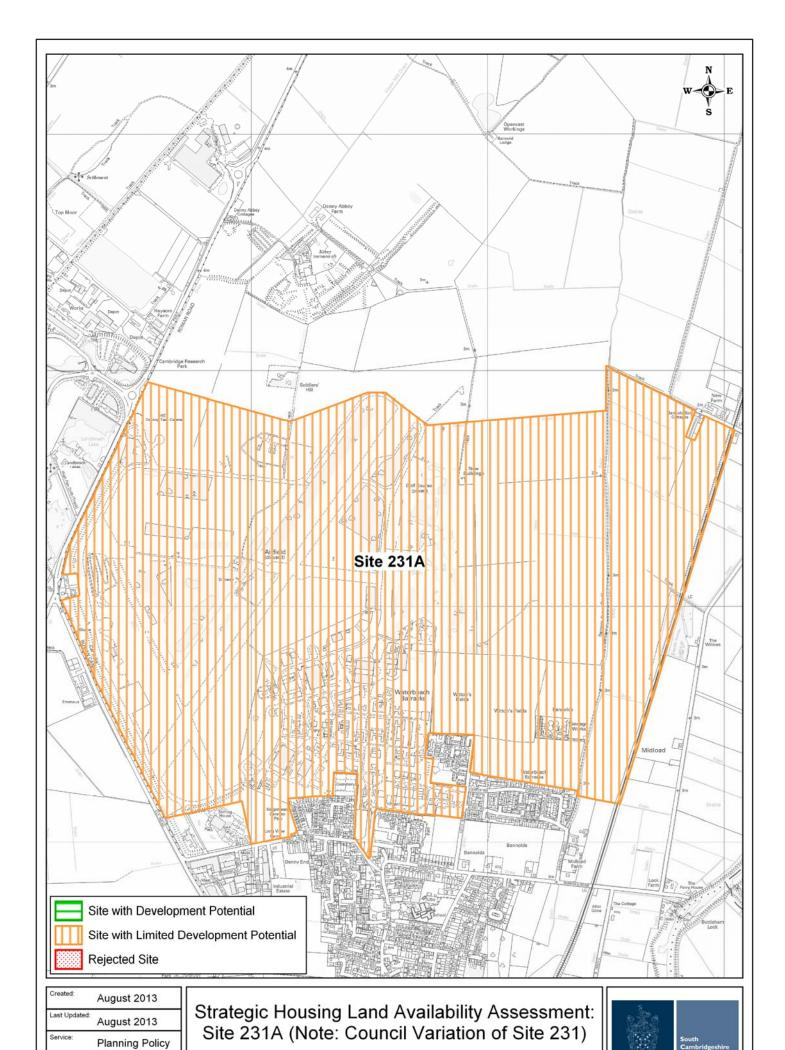
 Last Updated:
 June 2013

 Service:
 Planning Policy

 Scale:
 1:16000 @ A4

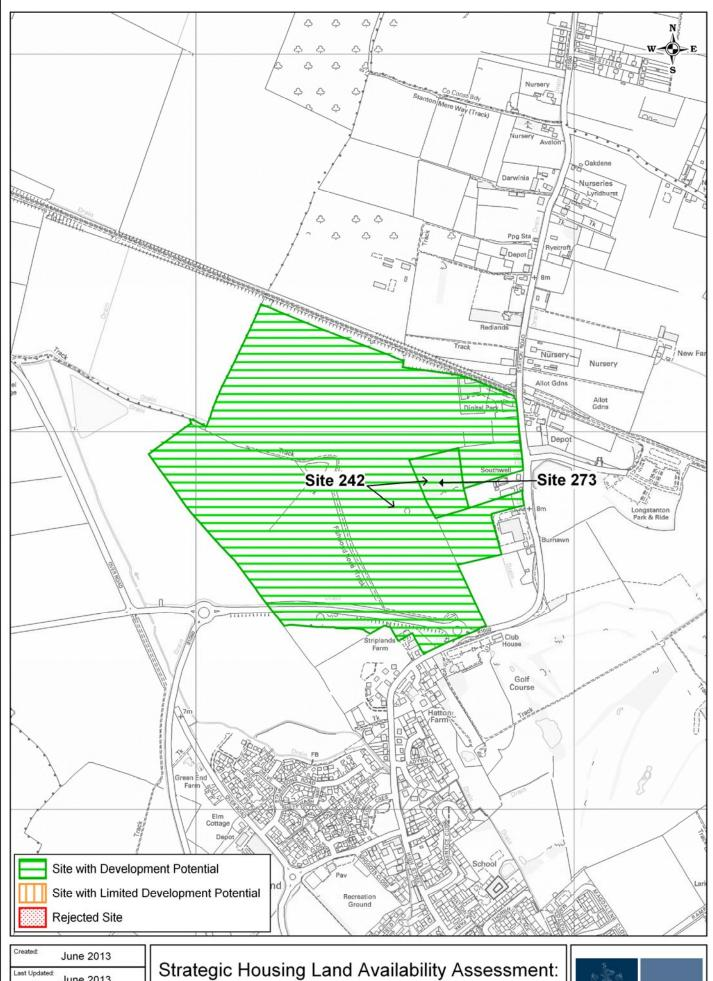
Strategic Housing Land Availability Assessment: New Settlement Site - Waterbeach New Town





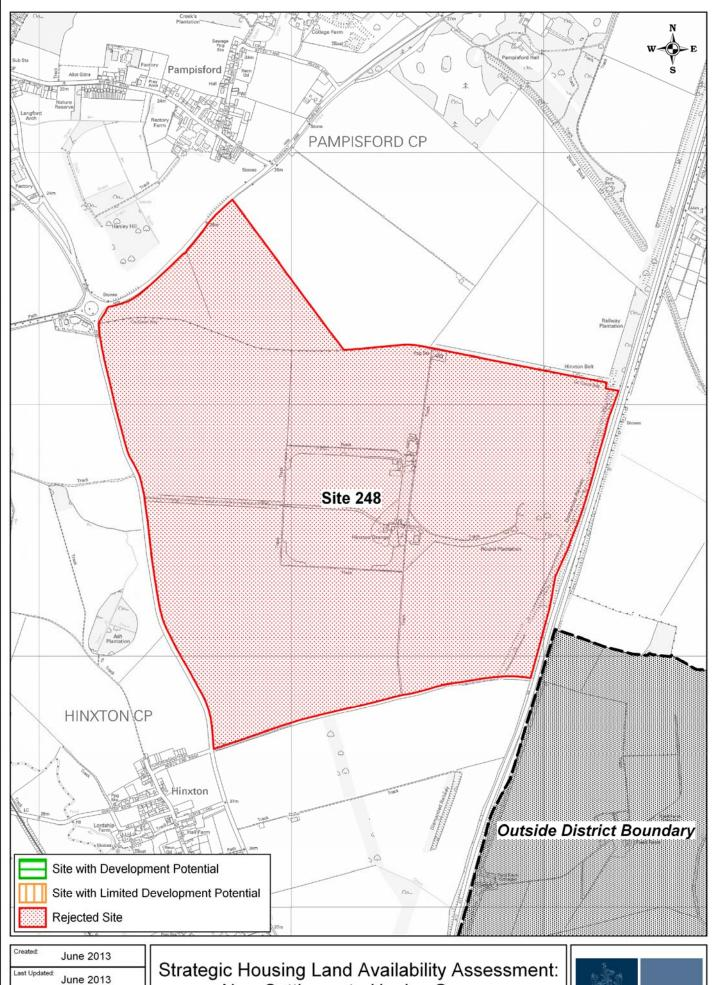
Reproduced from the Ordnance Survey Mapping with the permission of the Controller of Her Majesty's Stationery Office © Crown Copyright.
Unauthorised reproduction infringes Crown Copyright and may lead to prosecution or civil proceedings. SCDC Licence 100022500 (2013)

1:16000 @ A4



June 2013 New Settlement Site - Northstowe Reserve Planning Policy 1:8000 @ A4



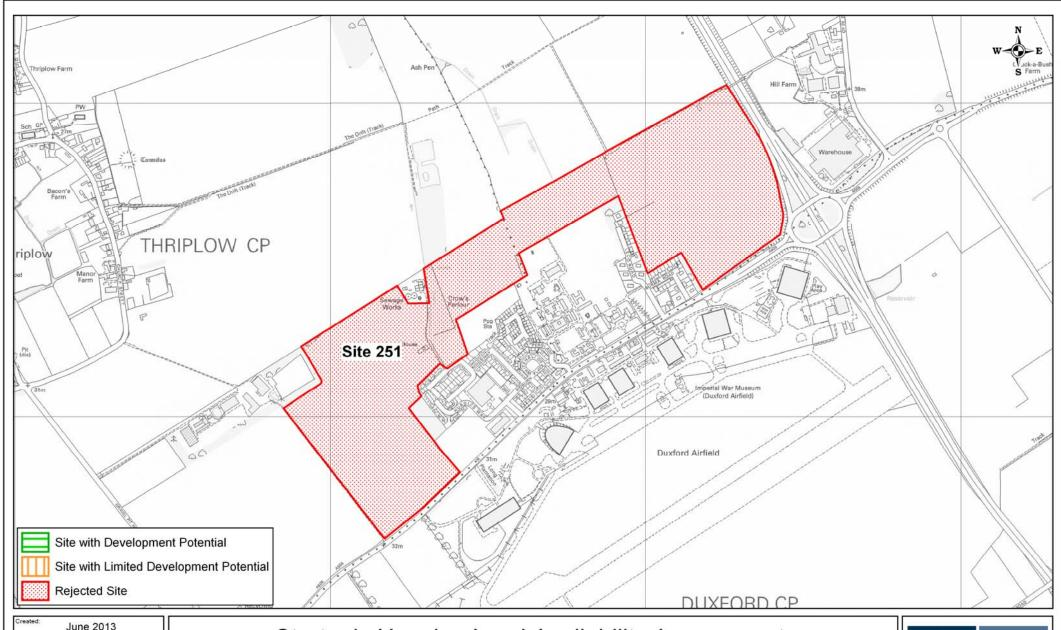


New Settlement - Hanley Grange



Reproduced from the Ordnance Survey Mapping with the permission of the Controller of Her Majesty's Stationery Office © Crown Copyright. Unauthorised reproduction infringes Crown Copyright and may lead to prosecution or civil proceedings. SCDC Licence 100022500 (2013)

Planning Policy 1:15000 @ A4



 Created:
 June 2013

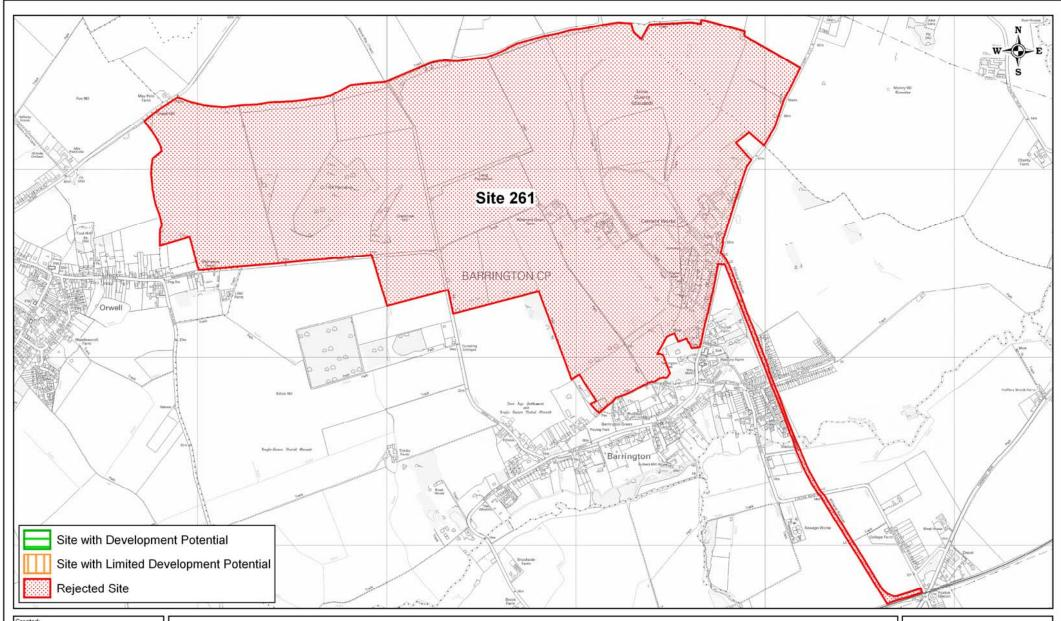
 Last Updated:
 June 2013

 Service:
 Planning Policy

 Scole:
 1:12000 @ A4

Strategic Housing Land Availability Assessment: New Settlement Site - Land at Heathfield





 Created:
 June 2013

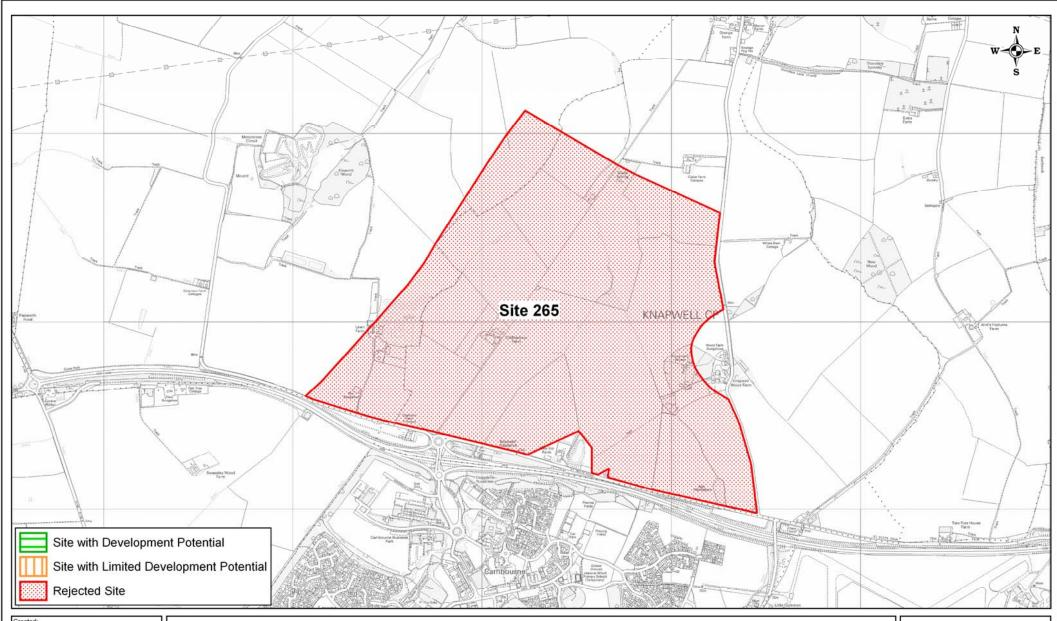
 Last Updated:
 June 2013

 Service:
 Planning Policy

 Scale:
 1:12000 @ A4

Strategic Housing Land Availability Assessment: New Settlement Site - Barrington Quarry





 Created:
 June 2013

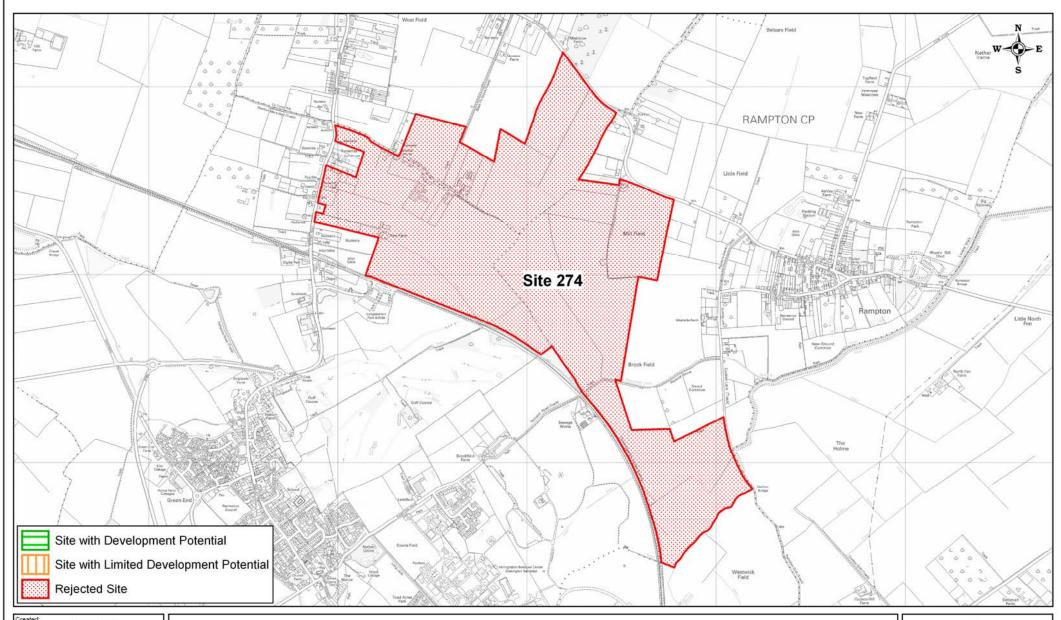
 Last Updated:
 June 2013

 Service:
 Planning Policy

 Scale:
 1:20000 @ A4

Strategic Housing Land Availability Assessment: New Settlement Site - Land to the north of A428, Cambourne





 Created:
 June 2013

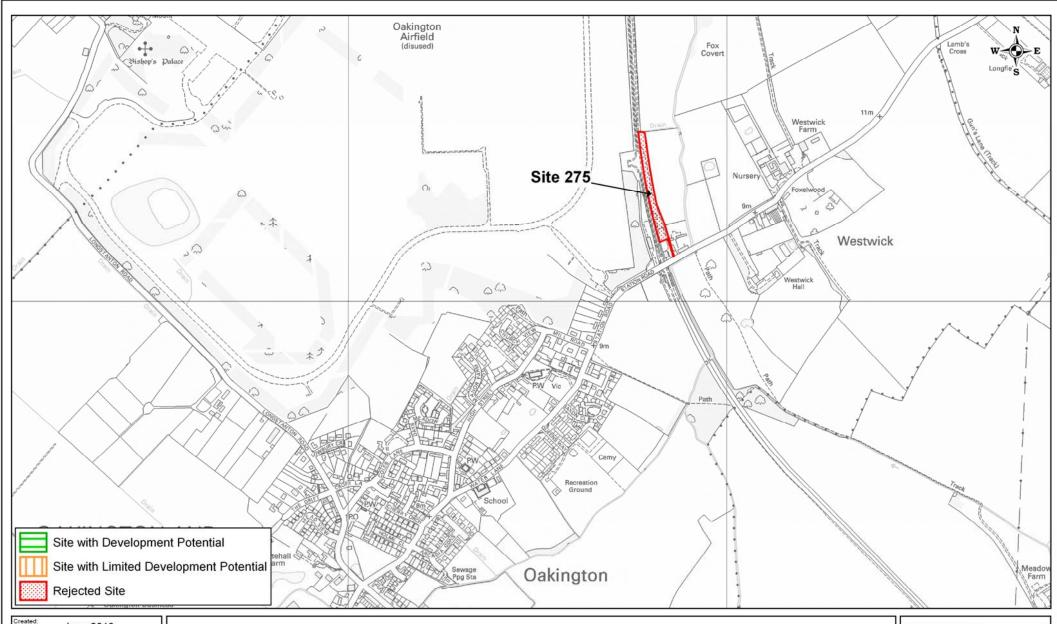
 Last Updated:
 June 2013

 Service:
 Planning Policy

 Scole:
 1:20000 @ A4

Strategic Housing Land Availability Assessment: New Settlement Site - north and east of Northstowe





Strategic Housing Land Availability Assessment: New Settlement Site - Old East Goods Yard, Oakington

